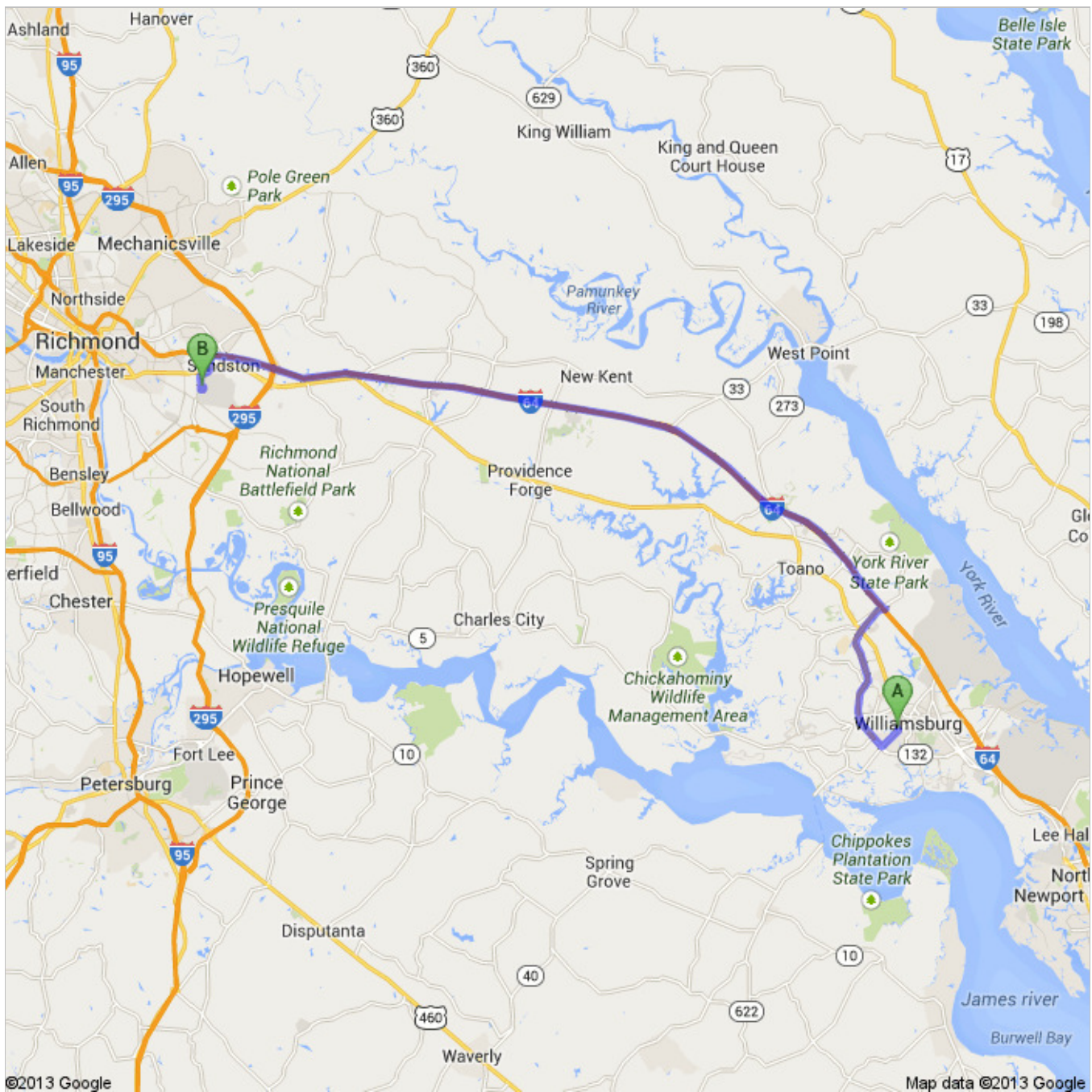





Directions to Richmond International Airport
1 Richard E Byrd Terminal Dr, Richmond, VA 23250
48.7 mi – about 49 mins




A 200 Ukrop Way, Williamsburg, VA 23185


1. Head **south** on **Ukrop Way** toward **Jamestown Rd** go 499 ft
total 499 ft

 2. Turn right onto **Jamestown Rd** go 1.1 mi
About 3 mins total 1.2 mi

 3. Turn right onto **VA-199 W/Humelsine Pkwy W** go 8.0 mi
About 9 mins total 9.2 mi

 4. Continue onto **State Rte 646/Newman Rd** go 0.1 mi
total 9.3 mi

 5. Take the ramp onto **I-64 W** go 36.9 mi
About 32 mins total 46.2 mi

 6. Take exit **197A** to merge onto **VA-156 S/S Airport Dr** toward **Richmond International Airport/Sandston** go 1.7 mi
Continue to follow S Airport Dr total 47.9 mi
About 4 mins

 7. Slight left onto **Richmond International Airport Dr** go 0.3 mi
total 48.2 mi

8. Continue onto **Richard E Byrd Terminal Dr** go 0.5 mi
Destination will be on the right total 48.7 mi
About 1 min

B **Richmond International Airport**
1 Richard E Byrd Terminal Dr, Richmond, VA 23250

These directions are for planning purposes only. You may find that construction projects, traffic, weather, or other events may cause conditions to differ from the map results, and you should plan your route accordingly. You must obey all signs or notices regarding your route.

Map data ©2013 Google

Directions weren't right? Please find your route on maps.google.com and click "Report a problem" at the bottom left.